

Arborist Report & Tree Preservation Plan

304 & 318 Spruce Street Oakville, ON

Prepared for:

Melrose Investments Inc

145 Reynolds St, Suite 400 Oakville, ON L6J 0A7

 $\underline{amahmoud@melroseinvestments.com}$

905-849-1360

Prepared By:

Davide Carnevale ASCA Registered #370 GreenPrint Consulting Arborists

dcarnevale@greenprintca.com 36 Southwind Terrace Oakville, On L6L 6K6 (T) 289-813-9250

April 26, 2023

Table of Contents

	Pag No.
Executive Summary	
Executive Summary	1
Introduction	
Introduction and History	2
Assignment	3
Tree Survey and Recommendations	
Tree Survey and Recommendations	4
Site Notes and Comments.	7
Conclusion	
Summary Table	9
Conclusion.	10
Appendix I	
Tree Preservation Guidelines	11
Appendix II	
Digital Images	14
Appendix III	
Trunk Formula Method	30
Appendix IV	
Assumptions and Limiting Conditions	31

Attachments: Tree Protection Plan – TPP-1

EXECUTIVE SUMMARY:

The above subject site is scheduled for development. As mandated by the Town of Oakville's Site Plan Bylaw the client is required to submit an Engineering Permit Application which necessitates an Arborist Report and Tree Preservation Plan. Such a report must be completed in accordance with the Town of Oakville's Tree Protection During Construction Procedure Policy, which takes into account both the Town of Oakville's *Private Tree Protection* (2017-038) and *Town Tree* By-laws (2009-025).

There are 43 regulated trees involved with this project of which 11 trees require removal and one (1) will incur injury as a consequence of construction. All remaining trees are clear of proposed construction and are scheduled to retain 100% of their prescribed tree preservation zones. Pursuant to the Town of Oakville's Tree Bylaws, the client will submit a permit application to remove 11 trees and injure 1. In compensation for the removal of 11 trees, it is anticipated that the client will plant 65 replacement trees onsite, pending the Town's review process.

It's the consultant's opinion that if tree preservation recommendations outlined in this report are implemented, this proposed development will not adversely affect the long-term health, safety and/or existing condition of all trees scheduled for preservation.

Using the Trunk Formula Method, the appraised value of town owned trees no. T1- T6 is \$46,140.00.

Successful tree preservation requires both the client and all associated parties become privy to the recommendations in this report and that such recommendations are implemented accordingly. Alternatively, failure to implement all the recommendations will cause unnecessary injury predisposing each tree to the potential of decline and/or increased risk of failure. Lastly, it's the client responsibility to fulfill all additional conditions as outlined in the Town issued permit.

INTRODUCTION:

I have been retained by the client to complete an arborist report concerning the above subject site. As mandated by the Town of Oakville's *Site Plan Bylaw* the client is required to submit an Engineering Permit Application which necessitates an Arborist Report and Tree Preservation Plan. Such a report must be completed in accordance with the Town of Oakville's Tree Protection During Construction Procedure Policy, which takes into account both the *Town of Oakville's Private Tree Protection* (2017-038) and *Town Tree By-laws* (2009-025).

HISTORY:

Prior to our site visit, the client provided GreenPrint Consulting Arborists a set of drawings that included a Plan of Survey and Topography , completed by R-PE Surveying Ltd, dated January 26, 2023 and a Site Plan - Proposal #1 provided by Melrose Investments Inc. Together, both Plans detail existing conditions and the proposed development changes, which includes the demolition of existing structures and construction of 7 proposed new two-storey dwellings with landscape features such as asphalt driveways, new curb cuts and softscaping. See attached Tree Protection Plan-TPP-1 for details.

The site is located in a mature residential community that is experiencing redevelopment with active projects located within the immediate area. The tree resource consists primarily of mature landscape trees and shrubs.

In accordance to the below listed relevant Laws, By-laws, Policies and forms, the applicant is required to complete an Arborist Report and Tree Preservation Plan as part of the Site Plan application process:

- Planning Act, R.S.O. 1990, c. P.13 https://www.ontario.ca/laws/statute/90p13?search=planning+act
- Site Plan By-law 2005-062 https://www.oakville.ca/assets/2011%20planning/SitePlanBylaw2005062.pdf
- Town of Oakville Private Tree Protection By-law 2017-038 https://www.oakville.ca/assets/general%20-%20residents/2017-038-PrivateTreeBylaw.pdf
- Town of Oakville Town Tree By-law 2009-025- https://assets.oakville.ca/blis/BylawIndexLibrary/2009-025.pdf
- Town of Oakville Tree Protection During Construction Procedure policy https://www.oakville.ca/townhall/en-tre-001-001.html
- Building, Planning and Development Engineering Applications and Forms https://www.oakville.ca/business/application-forms-guidelines.html
- Forestry Act https://www.ontario.ca/laws/statute/90f26
- Endangered Species Act https://www.ontario.ca/laws/statute/07e06

ASSIGNMENT

The assignment is as follows:

- 1. Survey all regulated trees within 6.0m of the edge of site disturbance, including construction related traffic and material storage, which will be affected by the proposed project, assess their condition and determine if they are suitable for preservation.
- 2. Using the client supplied Site Plan, complete tree impact assessment as it relates to all proposed works and provide recommendations for tree preservation.
- 3. Determine if proposed demolition and construction will adversely affect the health of such trees.
- 4. Calculate the total number of trees requiring removal and/or will incur injury as a consequence of construction and provide a quantitative summary for permit application purposes.

All field and appraisal work was completed by the author of this report being Davide Carnevale ASCA Registered #370 on April 21, 2023.

As the consulting arborist retained for this project, *GreenPrint Consulting Arborists* can be further retained (if necessary) to act as the Project Consulting Arborist (PCA) to provide on-site monitoring and implement any necessary remedial actions as required by the municipality.

TREE SURVEY AND RECOMMENDATIONS:

See attached Tree Protection Plan - TPP-1 plan for tree location, Table #1 for species identification, condition, and recommendations and Appendix II for corresponding Digital Images.

Table #1: 304 & 318 Spruce Street – Oakville

Table #1. 304 & 310 Sprace Street - Oakvine									
Tree #	Species	D ¹ B H (cm)	Dripline Diameter (m)	Condition ²	Category ³	Comments	Suitability ⁴ for Conservation	Recommendation ⁵	M ⁶ T P Z (M)
T1	Juglans nigra Black walnut	59	12	F	5	vigourous, average form & structure clear of proposed construction shall retain 100% of prescribed TPZ	M	Ps	3.6
T2	Juglans nigra Black walnut	77	16	G	5	-vigourous, good structure & form -proposed construction encroaches upon prescribed TPZ by 2%	G	PsI	4.8
Т3	Acer saccharinum Silver maple	107	14	P	5	-average vigour, poor form & structure; previously topped, advanced decay with active compartmentalization in leaders -clear of proposed construction -shall retain 100% of prescribed TPZ	P	Ps	6.7
T4	Juglans nigra Black walnut	53	12	G	5	-vigourous, good structure & form -in conflict with proposed development	G	Rv	3.6
T5	Gleditsia triacanthos Honey locust	16	6	F	5	- average vigour & structure , poor form -in conflict with proposed development	M	Rv	2.4
Т6	Juglans nigra Black walnut	64	12	F	5	 vigourous, average form and structure clear of proposed construction shall retain prescribed TPZ 	M	Ps	4.2

A rating of \mathbf{P} oor/ \mathbf{M} oderate/ \mathbf{G} ood is assigned to each tree taking in to account four factors which include, 1) Tree health 2) Structural integrity 3) Species response and 4) Tree Age and longevity, as recommended in the "For Tree Care Operation – Trees, Shrubs, and Other Woody Plant Maintenance Standard Practice" prepared as part of the "ANSI A300 Standards."

¹ **DBH:** Diameter at Breast Height is a measurement in centimeters, using a caliper tape, of the tree stem at 1.37 meters above existing grade. Neighbouring trees may be estimated due to restricted access.

² Condition: A rating of Hazardous/Dead/Poor/Fair/Good/Excellent was determined for each tree by visually assessing all the above ground components of the tree, using acceptable arboricultural procedures as recommended in the "Guide for Plant Appraisal", prepared under contract by the "Council of Tree & Landscape Appraisers (CTLA), an official publication of the International Society of Arboriculture (I.S.A.), 9th Edition, 2000".

³ Category: 1. Trees with diameters of 15 cm or more situated on private property on the subject site.

^{2.} Trees with diameters of 15 cm or more situated on private property, within 6 m of the subject site.

^{3.} Trees of all diameters situated on Town owned parkland within 6 m of the subject site.

^{4.} Trees of all diameters situated within a designated natural feature.

^{5.} Trees of all diameters situated within the Municipal road allowance adjacent to the subject site.

⁴ Suitability for Conservation:

⁵ **Recommendation**: Preserve (**Ps**), Preserve with Injury (**PsI**), Remove (**Rv**), Transplant (**Tp**)

⁶ **MTPZ**: Minimum tree protection zone distance as mandated by the Town of Oakville as per the Oakville Parks and Open Space Policy – Procedure no. 01-03-08 - "Tree Protection Specification For Construction Near Trees" – http://www.oakville.ca/Media_Files/DevelopmentProcess/TreeProtectionPolicy-Appendix3.pdf)

Tree #	Species	D B H (cm)	Dripline Diameter (m)	Condition	Category	Comments	Suitability for Conservation	Recommendation	MT P Z (M)
B1	Morus alba White mulberry	16	4	F	2	- vigourous, average form & structure - clear of proposed construction - shall retain 100% of prescribed TPZ	M	Ps	2.4
B2	Acer platanoides Norway maple	18	4	P	5	-vigourous, poor form & structure; growing from previous stump -clear of proposed construction -shall retain 100% of prescribed TPZ	M	Ps	2.4
N1	Acer saccharum Sugar maple	73	16	G	2	-vigourous, good structure & form -clear of proposed construction -shall retain 100% of prescribed TPZ	G	Ps	4.8
N2	Thuja occidentalis Eastern white cedar	15- 20	3	G	2	-hedgerow with 7 regulated stems -vigourous, good structure & form -clear of proposed construction -shall retain 100% of prescribed TPZ	G	Ps	2.4
N3	Picea glauca White spruce	18	6	G	2	-vigourous, good structure & form -clear of proposed construction -shall retain 100% of prescribed TPZ	G	Ps	2.4
N4	Thuja occidentalis Eastern white cedar	18	3	G	2	vigourous, good form and structure in conflict with proposed curb cut and new driveway	G	Ps	2.4
N5	Acer platanoides Norway maple	25		F	2	- vigourous, average structure & form - in conflict with proposed curb cut and new driveway	M	Ps	2.4
N6	Thuja occidentalis Eastern white cedar	18	3	G	2	-vigourous, good structure & form -clear of proposed construction -shall retain 100% of prescribed TPZ	G	Ps	2.4
N7	Acer saccharum Sugar maple	20		F	2	-vigourous, average structure & form -clear of proposed construction -shall retain 100% of prescribed TPZ	M	Ps	2.4
N8	Thuja occidentalis Eastern white cedar	15	3	G	2	-vigourous, good structure & form -clear of proposed construction -shall retain 100% of prescribed TPZ	G	Ps	2.4
N9	Thuja occidentalis Eastern white cedar	15	3	G	2	-vigourous, good structure & form -clear of proposed construction -shall retain 100% of prescribed TPZ	G	Ps	2.4
N10	Pinus strobus White pine	35	8	G	2	-vigourous, good structure & form -clear of proposed construction -shall retain 100% of prescribed TPZ	G	Ps	3.0
N11	<i>Picea abies</i> Norway spruce	56	6	P	2	-poor vigour, average form & structure -clear of proposed construction -shall retain 100% of prescribed TPZ	P	Ps	3.6
N12	<i>Quercus rubra</i> Red oak	18	5	G	2	- vigourous, good structure & form - clear of proposed construction - no portion of prescribed TPZ extends onto subject site	G	Ps	2.4
N13	Acer platanoides Norway maple	21	4	P	2	- multi-stem (13/9/8) - vigourous, poor form & structure; growing in clump from previous stump - clear of proposed construction - shall retain 100% of prescribed TPZ	P	Ps	2.4
N14	Acer platanoides Norway maple	53	12	P	2	-multi-stem (39/23/14/17/15) -vigourous, poor form & structure; growing in clump from previous stump -clear of proposed construction -shall retain 100% of prescribed TPZ	P	Ps	3.6
N15	Acer platanoides Norway maple	18	4	Р	2	- multi-stem (14/12) - vigourous, poor form & structure; growing in clump from previous stump - clear of proposed construction - no portion of prescribed TPZ extends onto subject site	Р	Ps	2.4

Tree #	Species	D B H (cm)	Dripline Diameter (m)	Condition	Category	Comments	Suitability for Conservation	Recommendation	MT P Z (M)
1	<i>Morus alba</i> White mulberry	97	16	F	1	-vigourous, average form & structure -in conflict with proposed development	M	Rv	6.0
2	Gymnocladus dioicus Kentucky coffee tree	104	20	G	1	- specimen tree - vigourous, good form & structure - in conflict with proposed development	G	Rv	6.4
3	Pyrus spp. Pear	26	4	P	1	-poor vigour, form & structure -clear of proposed construction -shall retain 100% of prescribed TPZ	P	Ps	2.4
4	<i>Catalpa</i> Catalpa	84	14	G	1	-vigourous, good form & structure -clear of proposed construction -shall retain 100% of prescribed TPZ	G	Ps	4.8
5	Acer platanoides Norway maple	66	14	F	1	-vigour, average form & structure; advanced decay in S limb, girdled root -clear of proposed construction -shall retain 100% of prescribed TPZ	M	Ps	4.2
6	Juglans nigra Black walnut	75	18	G	1	-vigourous, good form & structure -clear of proposed construction -shall retain 100% of prescribed TPZ	G	Ps	4.8
7	Juglans nigra Black walnut	87	20	G	1	- vigourous, good form & structure - clear of proposed construction - shall retain 100% of prescribed TPZ	G	Ps	5.4
8	Juglans nigra Black walnut	33	8	G	1	-vigourous, good form & structure -in conflict with proposed development	G	Rv	3.0
9	Acer negundo Manitoba maple	20	6	P	1	-vigourous, poor form & structure; growing on severe lean -in conflict with proposed development	P	Rv	2.4
10	Picea abies Norway spruce	62	10	G	1	-vigourous, good form & structure -in conflict with proposed development	G	Rv	4.2
11	Acer platanoides Norway maple	66	16	F	1	-vigourous, average form & structure; hydro line pruned -in conflict with proposed development	M	Rv	4.2
12	Picea abies Norway spruce	82	8	F	1	-average vigourous, poor form & structure, co-dominant stem -in conflict with proposed development	M	Rv	5.4
13	Acer platanoides Norway maple	61	10	F	1	- vigourous, average form & structure; girdled root -in conflict with proposed development	M	Rv	4.2
14	Picea abies Norway spruce	55	8	F	1	-average vigour, form & structure; dieback evident at top of canopy -in conflict with proposed development	M	Rv	3.6

SITE NOTES AND COMMENTS:

As listed above there are 43 regulated trees involved with this project of which 6 are Town owned located within the municipal road allowance, 2 are privately owned located on a mutual property line, 22 are privately owned located on a neighbouring property and 14 are privately owned located on the subject site, being trees no. T1- T6, B1, B2, N1 – N15 and 1 - 14, where N2 represents a hedgerow of 7 regulated stems. Due to limited site access the DBH measured was estimated for all neighbouring trees.

Boundary line trees are those that appear to be located on a mutual property line and have a portion of their trunk growing on the boundary between adjoining properties. The trunk is defined as the area that extends between the root collar to the first branch of the tree. Pursuant to the Ontario Forestry Act R.S.O. 1990, trees growing on the boundary are considered common property per Section 10(2) and any person who injures or destroys a tree growing on the boundary without the consent of the land owners is guilty of an offence per Section 10(3).

Tree Removal as a Consequence of Construction:

- 1. Eleven (11) trees are in direct conflict with the proposed structure and/or new driveways and as such require removal as a consequence of construction, being trees T4, T5, 1, 2, and 8-14. Pursuant to the Town of Oakville *Town Tree & Private Tree Protection Bylaws*, the client will be required to submit a permit application to remove 11 trees.
- 2. As per the Town's replacement compensation policy, one (1) tree must be planted for every 10cm DBH of healthy tree removed. The above 6 trees have a total DBH of 649cm and the client will be responsible to plant 65 replacement trees on site, the exact number will be determined pending the Town's review process, which includes reviewing the condition of each tree scheduled for removal and adjusting the total accordingly.

Tree Injury due to Encroachment within Prescribed TPZ:

- 1. Excavation to facilitate the foundation wall encroaches within the prescribed TPZ of tree no. T2 by 1%. This encroachment is located outside of the root zone responsible for structural support along the extreme outer edge of each tree preservation zone. Tertiary roots disturbed within these areas are likely to be no larger than 1- 2cm in diameter and can easily be ameliorated by retaining a qualified arborist to be on site to supervise excavation, root prune as required and fertilize to promote root regeneration. This tree is vigourous and has an excess of stored energy (carbohydrates) to easily recover from this minor disturbance. In this case, as mandated by the Town of Oakville Town Tree Bylaw, a permit to injure 1 tree is required as it's not possible to protect 100% of its prescribed TPZ.
- 2. Located within the TPZ's of trees no. 7 and T2 is an existing shed and concrete walkways that are scheduled to be removed and replaced with soft landscaping (sod). The following steps shall be implemented to avoid disturbance to roots:

- At the time of demolition, with a qualified project consulting arborist (PCA) on site
 to supervise activities within these TPZ's, remove the shed, concrete and sub-base
 material without disturbance to roots.
- Subsequently install vertical hoarding (Phase 2 Hoarding), as outlined in the Tree Protection Plan – TPP-1 to protect roots within the TPZ from any future construction disturbance.

Trees Requiring Horizontal Tree Protection (HTPZ)

1. In specific situations where the required full minimum TPZ cannot be provided, a horizontal (on grade) root protection system shall be installed to prevent soil compaction within the tree protection zone. In this case, construction access encroaches within the prescribed TPZs of trees no. T3 and N2, thus requiring the installation of HTPZ system – see attached Tree Protection Plan for location.

The HTPZ shall consist of the following:

- Apply a base layer of wood chips spread at a 15 cm (6") depth over the root area keeping 30cm clear of the trunk.
- Cover the wood chips with 3/4"overlapping plywood and subsequently bind together to prevent sheets from spreading apart.
- Once the construction project is completed, the plywood and wood chips shall be carefully removed without disturbing the original soil surface.

This preservation methodology ensures 100% of the prescribed TPZ is protected for both trees.

Trees with TPZs Extending Over Existing Protective Structures:

1. Trees no. T1 – T3, T6 and N1 are scheduled for preservation and currently have a portion of their prescribed TPZ extending over existing hard surfaces, such as the municipal roadway and concrete sidewalk. Roots located underneath or abutting these structures are inherently protected from compaction. With the above in mind, all roots within each of the prescribed TPZ's will be protected from compaction by installing hoarding along the edge of each structure, prior to the demolition phase, and along the outer edge of the prescribed TPZ zone; see attached Tree Protection Plan for details. This preservation methodology ensures 100% of roots within their prescribed TPZ are protected and as such will not be disturbed during construction.

General Notes:

- 1. During the time of inspection, no endangered species or high risk trees were surveyed while on site.
- 2. All remaining trees located on or within 6.0m of the subject site have a DBH less than 15cm, are non-regulated trees and therefore, were not included in this report.

- 3. The Private Tree Protection By-law 2008-156 amended as per 2009-145 regulates all trees, regardless of size, up until the Site Plan application date. During the Site Plan process trees shall not be removed as they are part of the formal submission. Once final Site Plan approval has been granted, the by-law is then superseded by conditions that are set out in the approved Site Plan.
- 4. Recommendations regarding neighbouring and/or boundary line trees do not supersede civil or common law property rights. The recommendation does not determine ownership and does not authorize the client to encroach or enter upon any property to remove or prune a tree without the corresponding owner's consent. It is the responsibility of all corresponding owners to manage their property in accordance to municipal standards, individual management objectives and pursuant to all related bylaws. It is the responsibility of the client to resolve any civil property laws and other property disputes regarding neighbouring trees listed in this report.
- 5. The appraised value of trees no. T1-T6 is \$46,140.00. The Trunk Formula Method (TFM) was used to appraise the tree as described in the "Guide for Plant Appraisal", prepared under contract by the "Council of Tree and Landscape Appraisers, an official publication of the International Society of Arboriculture (I.S.A.), 9th Edition, 2000", see Appendix III for Key Inputs and Trunk Formula Summary.
- 6. To further protect each tree scheduled for preservation from the potential of construction disturbance, the Tree Preservation Guidelines shall be implemented as outlined in Appendix I.

SUMMARY TABLE:

		Scheduled for	r Preservation	Remove		
			Preserve with	Due to	Regardless of	
Tree Category	Total	Preserve	Injury	construction	construction	
Town (tree located within municipal road allowance)	6	3	1	2	0	
Border (regulated tree located within on mutual property line)	2	2	0	0	0	
Neighbour (regulated tree located within 6m of subject site)	21	21	0	0	0	
Private (regulated tree located on subject site)	14	5	0	9	0	
Total	43	31	1	11	0	

CONCLUSIONS:

As listed in the Summary Table above, there are 43 regulated trees involved with this project of which 11 trees require removal and 1 will incur injury as a consequence of construction. Finally, with the above in mind, it's the consultant's opinion that if the Tree Protection Guidelines are implemented as outlined in this report, proposed construction will not adversely affect the long-term health, safety and/or existing condition of all trees scheduled for preservation.

Trusting this report meets your needs. For further information, you may contact me directly at (289) 813-9250 or at dcarnevale@greenprintca.com

GREENPRINT CONSULTING ARBORISTS

Davide Carnevale H.B.Sc.F. Senior Consulting Arborist

ASCA Registered #370


E-mail: dcarnevale@greenprintca.com

Appendix I: TREE PRESERVATION GUIDELINES

1.0 ESTABLISH TREE PROTECTION ZONE

The purpose of the tree protection zone (TPZ) is to prevent root damage, soil compaction and soil contamination. Workers and machinery shall not disturb the tree protection zone in any way. To prevent access, the following is required:

- 1.1 Install hoarding as per attached Tree Protection Plan in Appendix I.
- 1.2 Hoarding shall consist of the following:



1.3 When visibility is a consideration and **upon approval from the Town**, 1.2 meter high orange plastic web snow fencing on a 2"X4" frame is recommended.



- 1.4 No fill, equipment or supplies are to be stored within the tree protection zone.
- 1.5 Activities, which are likely to injure or destroy tree(s), are not permitted within the TPZ.
- 1.6 No objects may be attached to tree(s) within the TPZ.
- 1.7 Tree protection barriers are to be erected prior to the commencement of any construction or grading activities on the site and are to remain in place in good condition throughout the entire duration of the project.
- 1.8 Once all tree/site protection measures have been installed you must notify Urban Forestry staff to arrange for an inspection of the site and approval of the site protection requirements.
- 1.9 All Hoarding shall not be removed until all construction activity is complete.
- 1.10 A sign that is similar to the illustration below must be mounted on all sides of a tree protection barrier for the duration of the project. The sign should be a minimum of 40cm X 60cm and made of white gator board, laminates or equivalent material.

TREE PROTECTION ZONE (TPZ)

No grade change, storage of materials or equipment is permitted within the TPZ. The tree protection barrier must not be removed without the written authorization of Urban Forestry.

2.0 ROOT PRUNING

Where possible, hand dig areas closest to each tree to prevent any unnecessary tearing or pulling of roots. Removal of roots that are greater than 2.5 centimetres in diameter or roots that are injured or diseased should be performed as follows:

- 2.1 Preserve the root bark ridge (similar in structure to the branch bark ridge). Directional Root Pruning (DRP) is the recommended technique and should be used during hand excavation around tree roots. Roots are similar to branches in their response to pruning practices. With DRP, objectionable and severely injured roots are properly cut to a lateral root that is growing downward or in a favorable direction.
- 2.2 All roots needing to be pruned or removed shall be cut cleanly with sharp hand tools, by a Certified Arborist or by the PCA.
- 2.3 No wound dressings\pruning paint shall be used to cover the ends of each cut.

- 2.4 All roots requiring pruning shall be cut using any of the following tools:
 - Large or small loppers
 - Hand pruners
 - Small hand saws
 - Wound scribers
- 2.5 Avoid prolonged exposure of tree roots during construction keep exposed roots moist and dampened with mulching materials, irrigation or wrap in burlap if exposed for longer than 4 hours.

3.0 ESTABLISH MAINTENANCE PROGRAM

All maintenance work must be completed by the approved Project Consulting Arborist or an equivalent qualified arborist.

Pre-Construction:

3.1 Prune trees to remove deadwood, objectionable limbs while maintaining crown form.

During- Construction:

- 3.2 Irrigate tree preservation zones during drought conditions, June September, to reduce drought stress.
- 3.3 Inspect the site every month to ensure that all hoarding is in place and in good condition. Inspect the trees to monitor condition.

Post-Construction:

3.4 Trees require several years to adjust to the stress/injury and environmental changes that may occur during the development phase. In response, inspect the trees two times per year – May and September – to monitor condition for a minimum of 2 additional years.

4.0 LANDSCAPING

Any landscaping completed within the tree preservation zones, after construction is completed and hoarding has been removed, cannot cause damage to any of the trees or their roots. The trees must be protected for the same reasons listed above but without using hoarding.

- 4.1 **No grade changes** are permitted which include adding and/or removing soil.
- 4.2 **No excavation** is permitted that can cause damage to the roots of the tree.
- 4.3 **No heavy equipment** can be used to compact the soil within the tree preservation zone. Compaction is one of the leading agents that cause tree decline within urban settings.
- 4.4 Any hard -surface sidewalks, paths, etc. should be constructed using permeable products such as interlocking stone, etc.

Appendix: II

DIGITAL IMAGES



Photo #2:



Photo #3:



Photo #4:




Photo #5:



Photo #6:




Photo #7:




Photo #8:



Photo #9:




Photo #10:



Photo #11:




Photo #12:





Photo #14:





Photo #15:



Photo #16



Appendix III:

TRUNK FORMULA METHOD

The method that will be used to appraise the tree is the Trunk Formula Method (TFM) as described in the "Guide for Plant Appraisal", prepared under contract by the "Council of Tree and Landscape Appraisers, an official publication of the International Society of Arboriculture (I.S.A.), 9th Edition, 2000". The trunk formula method is used to appraise the monetary value of trees considered too large to be replaced with nursery or field-grown stock. Determination of the value of a tree is based on the cost of the largest commonly available transplantable tree and its cost of installation, plus the increase in value due to the larger size of the tree being appraised. These values are adjusted according to the species, health and location. This method of appraisal is endorsed by several reputable organizations including the American Society of Consulting Arborist, the I.S.A. and the Tree Care Industry.

TABLE 1: KEY INPUTS

Replacement Cost	\$815.00
Species factor ⁷	
Black walnut (Juglans nigra)	(79/
• Silver maple (Acer saccharinum)	67% 60%
Honey locust (Gleditsia triacanthos)	66%
Basic Price ⁸	\$6.51 cm ²
Location Factor taking into account the following:	
■ Site Rating – (75%)	77%
■ Contributing Rating – (77%)	7770
■ Placement Rating – (78%)	

TABLE 2: TRUNK FORMULA SUMMARY

TREE #	DBH (CM)	Replacement Cost	BASIC PRICE \$	TRUNK AREA DIFFERENCE	SPECIES %	CONDITION %	LOCATION %	APPRAISED VALUE \$
T1	59	815	6.51	2734	0.67	0.70	0.77	6700
T2	77	815	6.51	4546	0.67	0.80	0.77	12500
Т3	107	815	6.51	7977	0.60	0.55	0.77	13400
T4	53	815	6.51	2206	0.67	0.80	0.77	6200
T5	16	815	6.51	201	0.66	0.65	0.77	640
Т6	64	815	6.51	3217	0.67	0.60	0.77	6700
								\$46,140.00

-

⁷ Ontario Supplement to the Guide for Plant Appraisal, 8th Edition

⁸ See above.

Appendix IV:

ASSUMPTION AND LIMITING CONDITIONS

- 1. Care has been taken to obtain all information from reliable sources. All data has been verified insofar as possible; however *GreenPrint Consulting Arborists* can neither guarantee nor be responsible for the accuracy of information provided by others.
- 2. Excerpts or alterations to the report, without the authorization of the author or his company invalidates its intent and/or implied conclusions. This report may not be used for any expressed purpose other than its intended purpose and alteration of any part of this report invalidates the report.
- 3. Unless expressed otherwise: 1) information contained in this report covers only those items that were examined and reflect the condition of those items at the time of inspection; and 2) the inspection was made using accepted arboricultural techniques and is limited to visual examination of accessible items without climbing, dissection, probing or coring and detailed root examination involving excavation. While reasonable efforts have been made to assess trees outlined in this report, there is no warranty or guarantee, expressed or implied, that problems or deficiencies with the tree(s) or any part(s) of them may not arise in the future. All trees should be inspected and re-assessed periodically.
- 4. This Report has been prepared by using the latest drawings and information provided by the client and may be intended for inclusion in a site plan approval or a similar planning submission. However, any subsequent design or site plan alteration affecting regulated trees may require revisions to this report.
- 5. Links / URLs found within the report to access web-based resources are current to the date of the report.
- 6. The determination of ownership of any subject tree(s) is the responsibility of the owner and any civil or common-law issues, which may exist between property owners with respect to trees, must be resolved by the owner. A recommendation to remove or maintain tree(s) does not grant authority to encroach in any manner onto adjacent private properties.