

PLANT LIST

KEY BOTANICAL NAME

MALUS 'RINKI'

FAGUS SYLVATICA 'RED OBELISK'

HYDRANGEA MACROPHYLLA 'NIKKO BLUE'

GYMNOCLADUS DIOICUS

LIRIODENDRON TULIPIFERA

COMMON NAME

RED OBELISK BEECH

RINKI CRABAPPLE

TULIP TREE

KENTUCKY COFFEE TREE

NIKKO BLUE HYDRANGEA

SIZE

60мм САІ

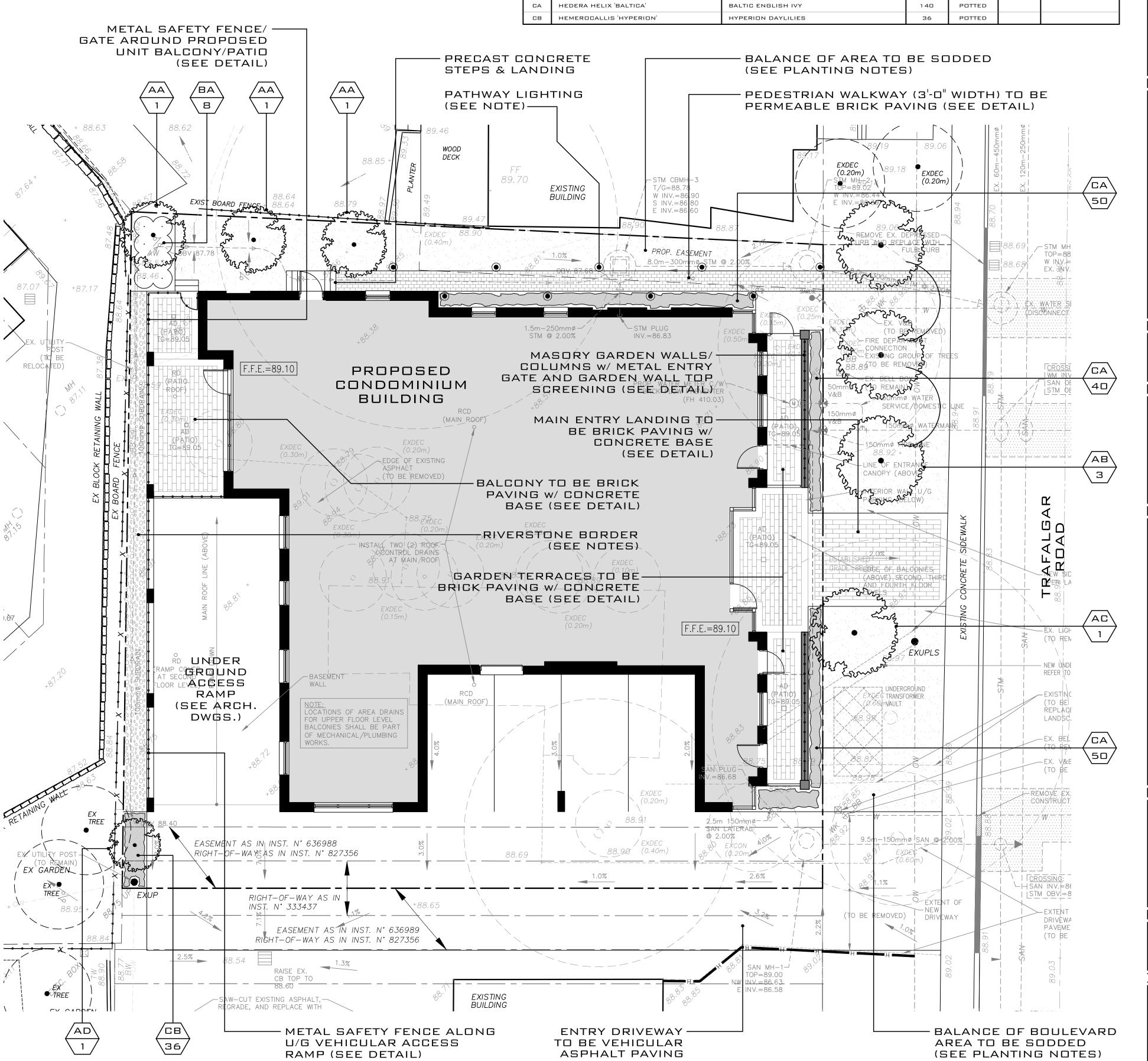
100MM CAL

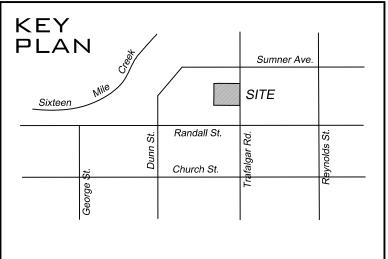
100MM CAL

60мм CAL

80см НТ

COND REMARKS





PLANTING NOTES:

ALL AREAS NOTED AS SODDED TO HAVE #1 NURSERY GROWN SOD W/200MM DEPTH (MINIMUM) TOPSOIL (TYPICAL)

ALL PLANTED AREAS TO HAVE 300MM

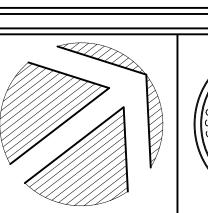
DEPTH (MINIMUM) OF PLANTING MIX,
AND 100MM DEPTH (MINIMUM) OF
BLACK COMPOSTED BARK MULCH
BY GRO-BARK LIMITED
(NOTE: MULCH LEVEL TO BE 100MM
ABOVE SOD LEVEL)

RIVERSTONE NOTES:

AREA NOTED AS RIVERSTONE BORDER TO HAVE 3"-5" DIAMETER RIVERSTONE WITH LANDSCAPE FILTER FABRIC (CONTINUOUS)

| REVISIONS: | | | | |
|------------|------------|------------------------------------|-----|--|
| DATE | NO. | ITEM | BY | |
| 26/04/18 | - 1 | ISSUED FOR SITE PLAN APPROVAL | DOB | |
| 15/06/18 | 02 | REVISIONS PER S.P.A. COMMENTS | DOB | |
| 12/10/18 | 03 | REVISIONS PER BUILDING LAYOUT | DOB | |
| 07/01/19 | 04 | REVISIONS PER S.P.A. COMMENTS | DOB | |
| 25/03/19 | 0 5 | LANDSCAPE/TREE CANDPY REVISIONS | DOB | |
| 16/03/20 | 06 | PERMEABLE PAVING WALKWAY ADDED | DOB | |
| 10/09/20 | 07 | PROPOSED TREE RELOCATED | DOB | |

PLT10/09/2



LANDSCAPE ARCHITECTS
LANDSCAPE DESIGN, CONSULTATION
& PROJECT MANAGEMENT



DANIEL J. O'BRIEN & associates Itd.

TEL: 905-985-4466

associates @ bellnet.ca

WEB: www.obrien

associates.ca

798 BESSBOROUGH DRIVE OSHAWA, ONTARIO

L1G 4H2

PROJECT:

TRAFALGAR DAKS
CONDOMINIUMS

158 TRAFALGAR ROAD

OAKVILLE, ONTARIO

DRAWING:

LANDSCAPE PLAN, PLANT LIST AND CONSTRUCTION DETAILS

| DATE: A | PR 2018 | PROJECT NO: | |
|-----------|---------|-------------|--|
| DESIGNED: | DOB | 2018-02 | |
| DRAWN: | RPR | | |
| CHECKED: | DOB | DRAWING NO: | |
| | | l 1 nf 2 | |
| SCALE: | 1:100 | | |